4.4.2 - There are established systems and procedures for maintaining and utilizing physical, academic and support facilities – classrooms, laboratory, library, sports complex, computers, etc.





DUSTBIN CAN

Tirupathur, Tamil Nadu, India GH39+FHG, Achamangalam, Tirupathur, Tamil Nadu 635601, India Lat 12.503763° Long 78.568863° 12/04/22 10:25 AM GMT +05:30



NO THEN

1

AT LOS FERL

NO BAND WASE

Tirupathur, Tamil Nadu, India GH39+FHG, Achamangalam, Tirupathur, Tamil Nadu 635601, India Lat 12.503763° Long 78.568863° 12/04/22 10:26 AM GMT +05:30

WHERE

Tirupathur, Tamil Nadu, India GH39+FHG, Achamangalam, Tirupathur, Tamil Nadu 635601, India Lat 12.503763° Long 78.568863° 12/04/22 10:26 AM GMT +05:30




Tirupathur, Tamil Nadu, India GH39+FHG, Achamangalam, Tirupathur, Tamil Nadu 635601, India Lat 12.503763° Long 78.568863° 12/04/22 10:27 AM GMT +05:30

Google

Tirupathur, Tamil Nadu, India GH39+FHG, Achamangalam, Tirupathur, Tamil Nadu 635601, India Lat 12.503763° Long 78.568863° 12/04/22 10:27 AM GMT +05:30

DRINKING WATER

Tirupathur, Tamil Nadu, India GH39+FHG, Achamangalam, Tirupathur, Tamil Nadu 635601, India Lat 12.503763° Long 78.568863° 12/04/22 10:32 AM GMT +05:30



Tirupathur, Tamil Nadu, India GH39+FHG, Achamangalam, Tirupathur, Tamil Nadu 635601, India Lat 12.503763° Long 78.568863° 12/04/22 10:28 AM GMT +05:30

HAND WASH ONLY



The second

Tirupathur, Tamil Nadu, India GH39+FHG, Achamangalam, Tirupathur, Tamil Nadu 635601, India Lat 12.503763° Long 78.568863° 12/04/22 10:32 AM GMT +05:30



30 LWG SHE

Tirupathur, Tamil Nadu, India GH39+FHG, Achamangalam, Tirupathur, Tamil Nadu 635601, India Lat 12.503763° Long 78.568863° 12/04/22 10:31 AM GMT +05:30

BAND WASH O

CAMPUS, ICT

Tirupathur, Tamil Nadu, India GH39+FHG, Achamangalam, Tirupathur, Tamil Nadu 635601, India Lat 12.503763° Long 78.568863° 12/04/22 10:34 AM GMT +05:30

600

XEROX FRONT & JACK RS.

XERON FRONT

Tirupathur, Tamil Nadu, India GH39+FHG, Achamangalam, Tirupathur, Tamil Nadu 635601, India Lat 12.503763° Long 78.568863° 12/04/22 10:35 AM GMT +05:30

MERONY &

Tirupathur, Tamil Nadu, India GH39+FHG, Achamangalam, Tirupathur, Tamil Nadu 635601, India Lat 12.503763° Long 78.568863° 12/04/22 10:35 AM GMT +05:30

Tirupathur, Tamil Nadu, India GH39+FHG, Achamangalam, Tirupathur, Tamil Nadu 635601, India Lat 12.503763° Long 78.568863° 12/04/22 10:36 AM GMT +05:30

Google

SACRED HEART STUDENT SERVICES


STATIONERY

Tirupathur, Tamil Nadu, India GH39+FHG, Achamangalam, Tirupathur, Tamil Nadu 635601, India Lat 12.503763° Long 78.568863° 12/04/22 10:36 AM GMT +05:30




Tirupathur, Tamil Nadu, India GH39+FHG, Achamangalam, Tirupathur, Tamil Nadu 635601, India Lat 12.503763° Long 78.568863° 12/04/22 10:36 AM GMT +05:30

BOOK DEPO



Tirupathur, Tamil Nadu, India GH39+FHG, Achamangalam, Tirupathur, Tamil Nadu 635601, India Lat 12.503763° Long 78.568863° 12/04/22 10:37 AM GMT +05:30







GPS Map Camera Tirupathur, Tamil Nadu, India GH39+FHG, Achamangalam, Tirupathur, Tamil Nadu 635601, India Lat 12.503763° Long 78.568863°

12/04/22 10:38 AM GMT +05:30

5000

STATIONERY SHOP



Tirupathur, Tamil Nadu, India GH29+WPW, SH-18 Vaniyambadi Road, Tirupathur, Tamil Nadu 635601, India Lat 12.502497° Long 78.569169° 12/04/22 11:00 AM GMT +05:30

Tirupathur, Tamil Nadu, India

GH39+FHG, Achamangalam, Tirupathur, Tamil Nadu 635601, India Lat 12.503763° Long 78.568863° 12/04/22 10:40 AM GMT +05:30



Tirupathur, Tamil Nadu, India GH29+WPW, SH-18 Vaniyambadi Road, Tirupathur, Tamil Nadu 635601, India Lat 12.502497° Long 78.569169° 12/04/22 11:00 AM GMT +05:30

PARKING AREA

Joogle

